



Heavy Rainfall & Possible Flooding

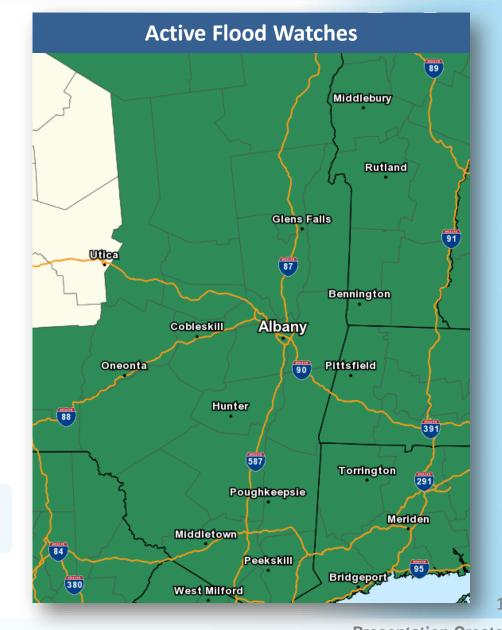
Decision Support Briefing #4 As of: 4:30 PM Friday, April 19, 2019



What Has Changed? ✓ None

Weather Forecast Office

Albany, NY



Presentation Created 4/19/2019 4:43 PM







۲

Main Points

Hazard	Impacts	Location	Timing
River Flooding	Moderate to heavy rainfall on nearly saturated ground with already elevated water levels will result in significant river rises and possible flooding.	The southern Adirondacks, Lake George Region and southern Vermont.	This evening through Sunday
Flooding	Urban, low lying and poor drainage flooding is possible. Isolated flash flooding cannot be ruled out.	All of eastern New York and western New England, especially the Catskills, Capital Region & mid Hudson Valley	This evening through Saturday afternoon

River Observations and Forecasts

https://water.weather.gov/ahps2/index.php?wfo=aly







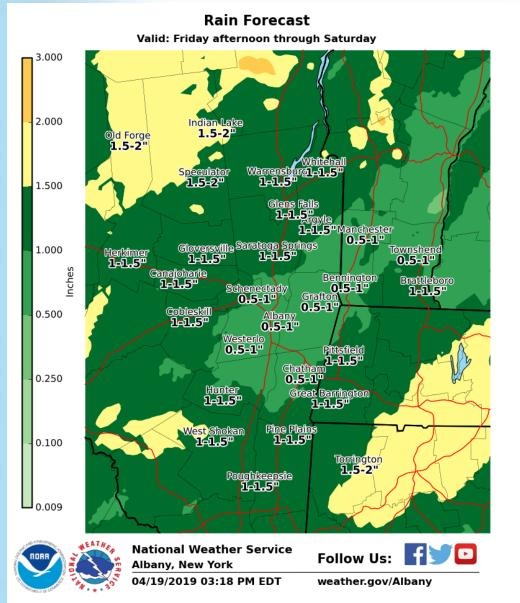


bany.

ΑΙ







Follow us on Twitter

Forecast Rainfall Amounts: Tonight Through Saturday



Follow us on Facebook 🛛 💽 Follow us on YouTube

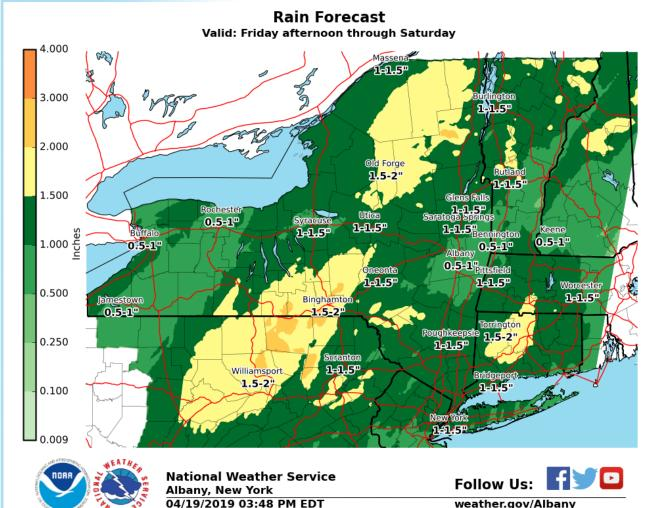
Presentation Created 4/19/2019 4:43 PM



bany

ΑΙ





Follow us on Twitter

ONAL WEATHER SERVICE

Forecast Rainfall **Amounts: Tonight Through** Saturday



4

٢



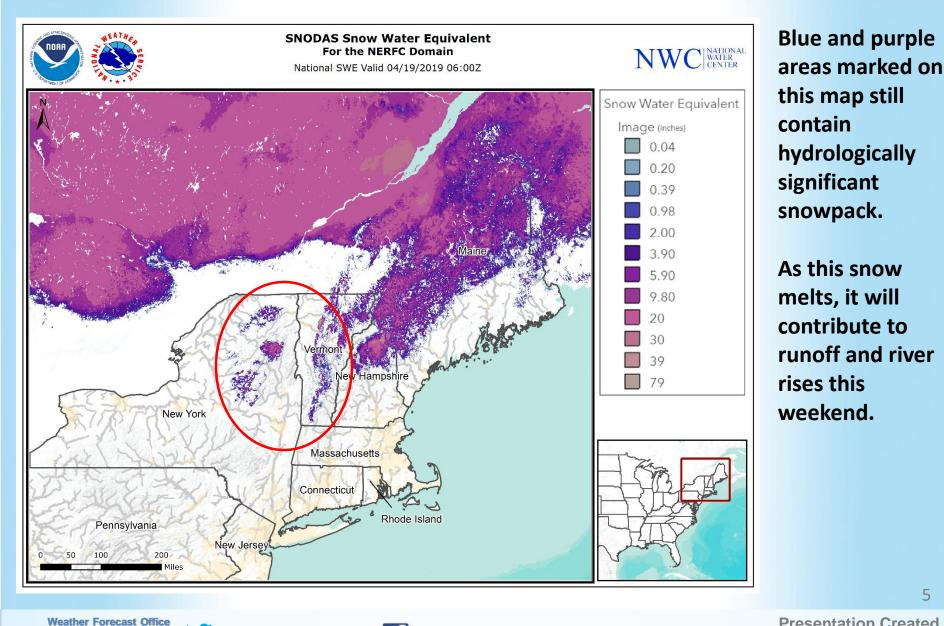
F Follow us on Facebook 🛛 💽 Follow us on YouTube

Presentation Created 4/19/2019 4:43 PM



Albany





Follow us on Twitter

Follow us on Facebook **P**Follow us on YouTube

JATIONAL WEATHER SERVICE

Presentation Created 4/19/2019 4:43 PM

5



Albany, NY

Follow us on Twitter



Rest of Today - 8 AM Saturday

F Follow us on Facebook 🛛 💽 Follow us on YouTube



Probability that heavy rainfall will cause localized urban, poor drainage or small stream flooding within 25 miles of your location.

٢

5-10% 10-20% 20-50% > 50%

6

Presentation Created 4/19/2019 4:43 PM



Albany, NY

Follow us on Twitter



8 AM Saturday - 8 AM Sunday

F Follow us on Facebook 🛛 💽 Follow us on YouTube



Probability that heavy rainfall will cause localized urban, poor drainage or small stream flooding within 25 miles of your location.

٢

5-10% 10-20% 20-50% > 50%

Presentation Created 4/19/2019 4:43 PM





Event Summary

DNAL WEATHER SERVICE

- Confidence is MODERATE that this event will occur and MODERATE on expected impacts
- ✓ Period of greatest impact for Flash Flooding: Tonight into Saturday
- ✓ Period of greatest impact for **River Flooding**: Saturday into Sunday



Moderate to heavy rainfall on nearly saturated ground with already elevated water levels will result in significant river rises and possible flooding, especially across the Adirondacks and western New England. River crests expected Saturday and Sunday.



Urban, low lying, poor drainage flooding and isolated flash flooding is possible this evening into Saturday afternoon for all of the region, with the eastern Catskills, Capital Region and mid Hudson Valley most at risk.













Contact and Next Briefing Information



Next Briefing When: By 6 AM Saturday Method: By Email





Disclaimer: The information contained within this briefing is time-sensitive, do not use after 6 AM Saturday, April 20, 2019



