

TROPICAL STORM ISAIAS BRIEFING

5:00 PM ET
Monday, August 3, 2020
Prepared by: WFO Boston/Norton, MA

What has changed: Flash Flood Watch expanded in western Massachusetts and western Connecticut.

Disclaimer: The information contained within is time-sensitive. Do not use after 6:00am EDT Tuesday.

www.weather.gov/box

Situation Overview



Boston/Norton MA WEATHER FORECAST OFFICE

Tropical Storm Isaias

Hazard	Impacts	Location	Timing
Wind	There is the potential for damaging winds.	All of southern New England	Tuesday afternoon into early Wednesday
Storm Surge/ Inundation	Minor coastal flooding. Locally 1 to 2 feet of inundation possible.	South coast	Tuesday evening
Flooding Rain	There is the potential for significant amounts of rainfall that could lead to flash flooding	Western Massachusetts and western Connecticut	Tuesday into Wednesday morning
Tornado	There is a potential for isolated tornadoes	All of southern New England	Tuesday afternoon and evening
Marine	There is the potential for dangerous conditions. High rip current risk on the south coast.	All waters coastal and nearshore waters	Tuesday and Wednesday

8/3/2020 5:32 PM

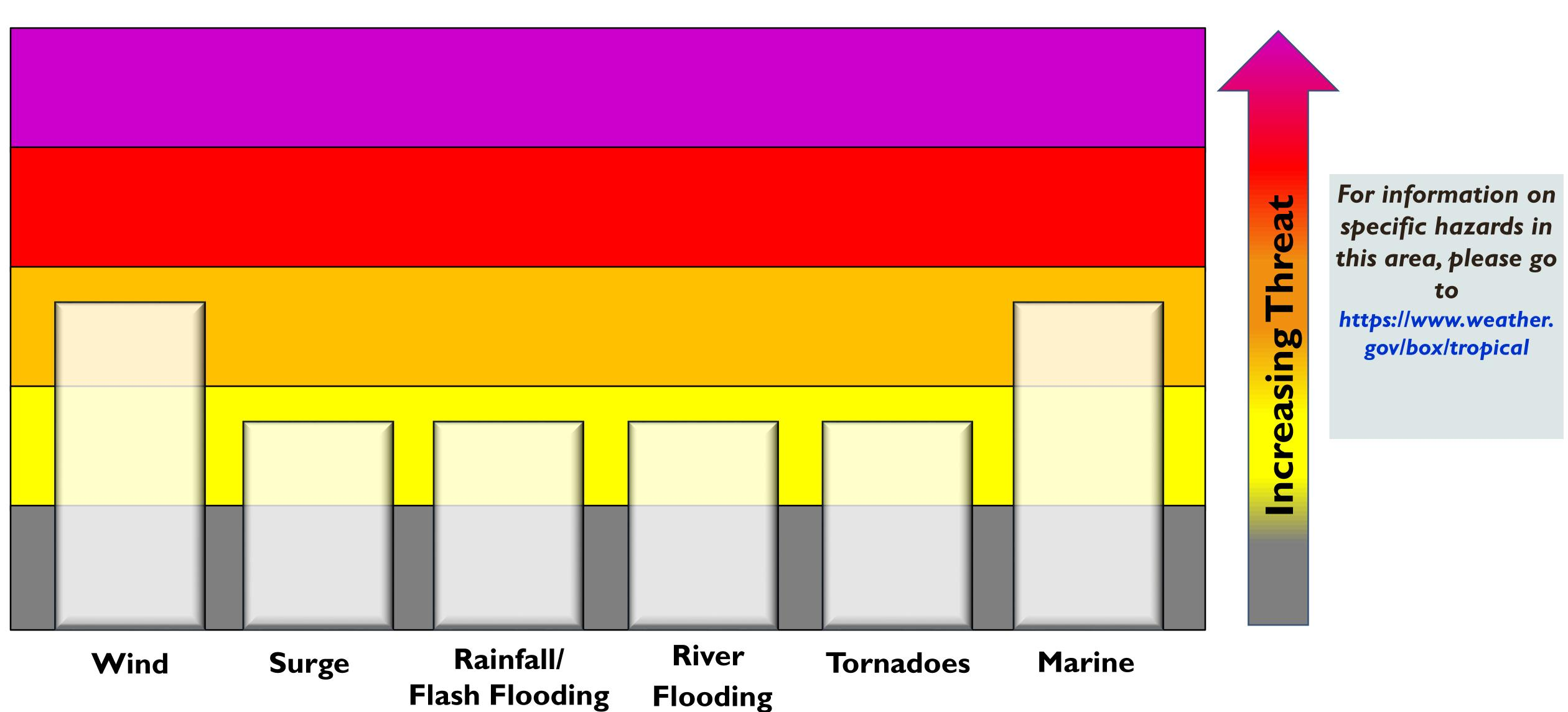
Threat Levels

Tropical Storm Isaias



Boston/Norton MA

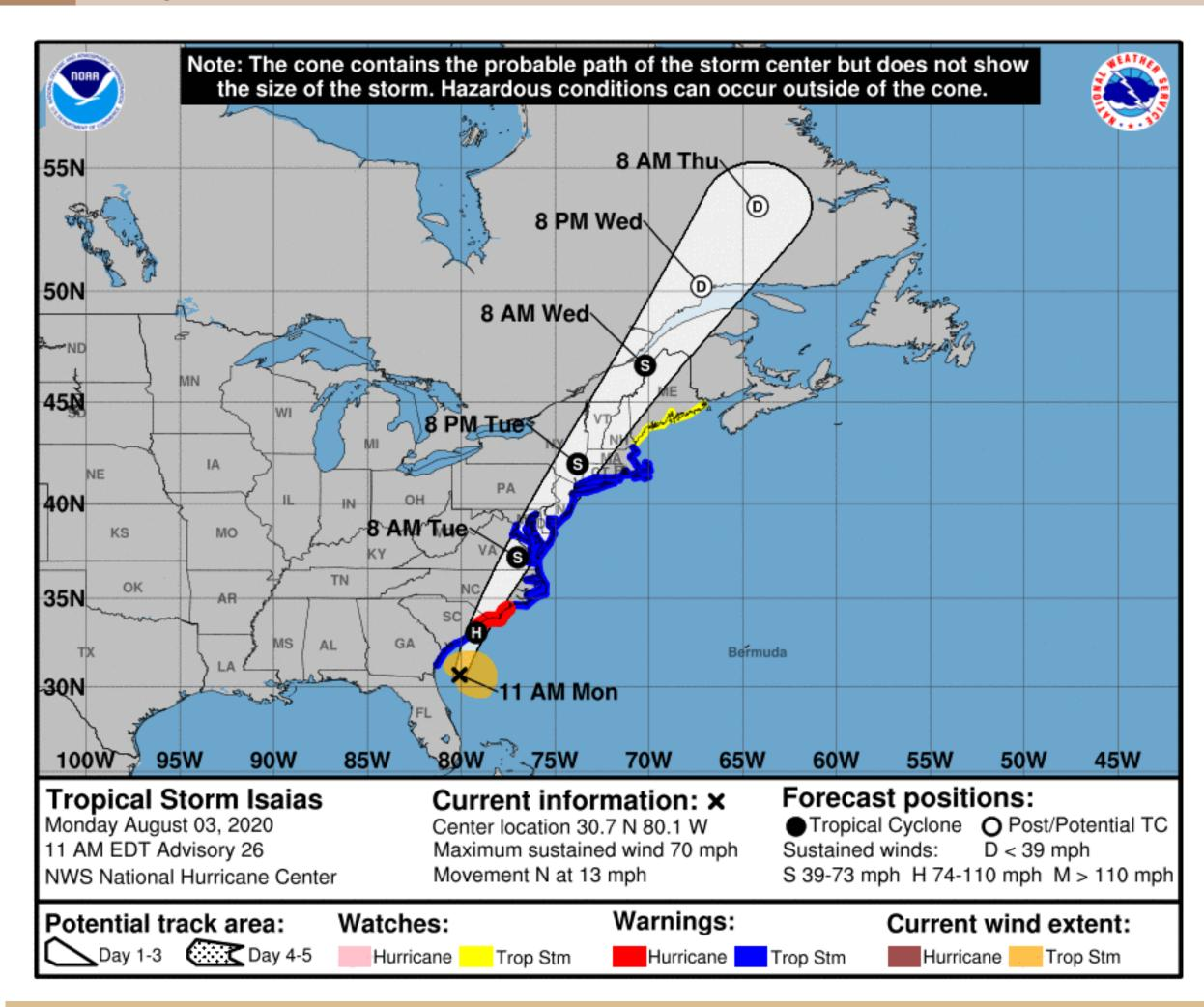




Situation Overview

Tropical Storm Isaias





NOTE: Do not focus on the exact track. Impacts can occur well outside the area enclosed by the cone.

New Information

 Flash Flood Watch expanded in portions of western MA and CT.

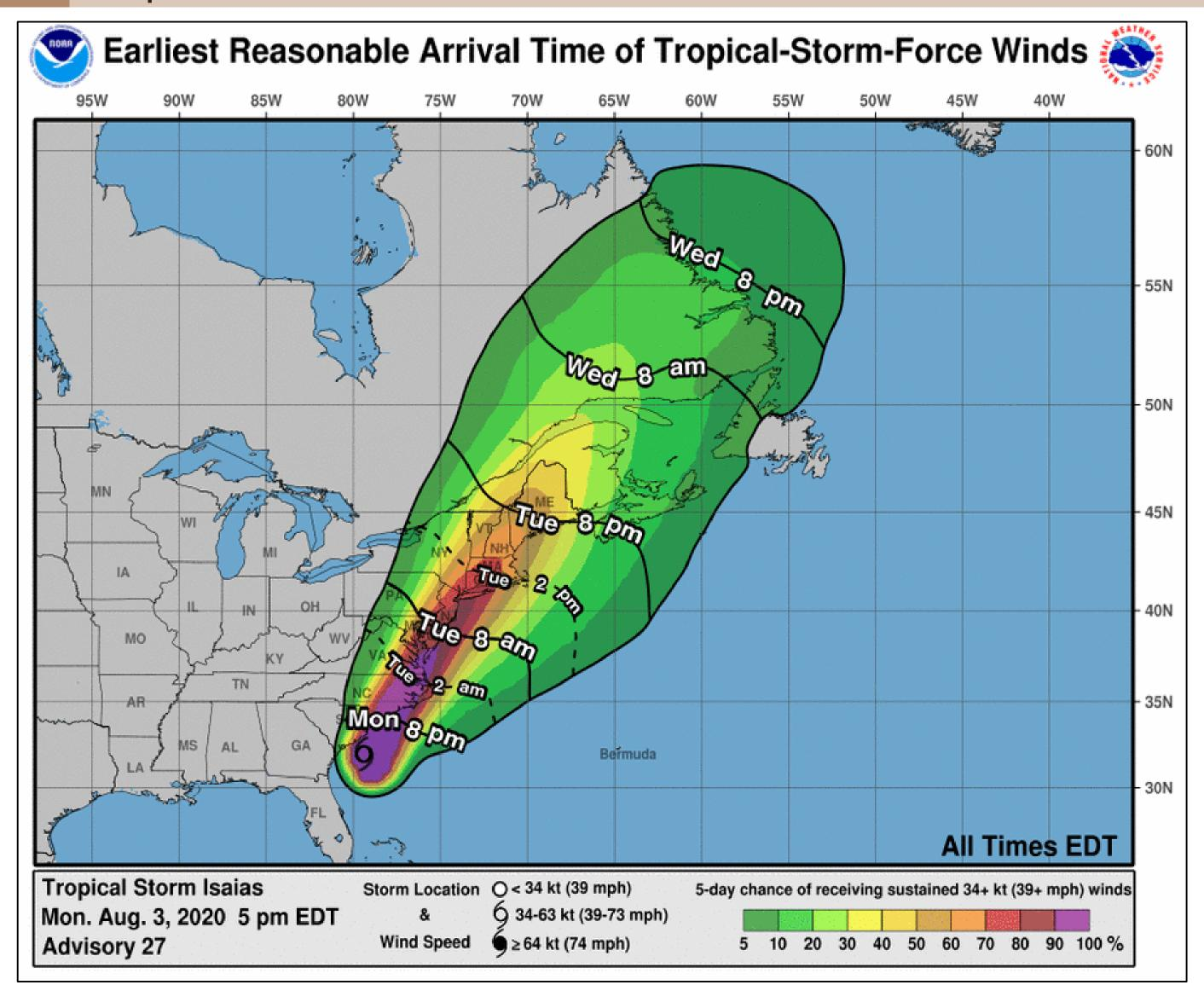
Concerns

- Potential for 2-4" heavy rain with localized 6" in Western MA and Northern CT, especially over the Berkshires
- Strong winds, sustained 25-35 mph with gusts 40-50 mph. Low risk of 60 mph gusts. Could lead to downed trees and power outages
- Dangerous rip currents and minor coastal flooding, especially for South-facing beaches.

Earliest Reasonable Time of Arrival

Boston/Norton MA WEATHER FORECAST OFFICE

Tropical Storm Isaias

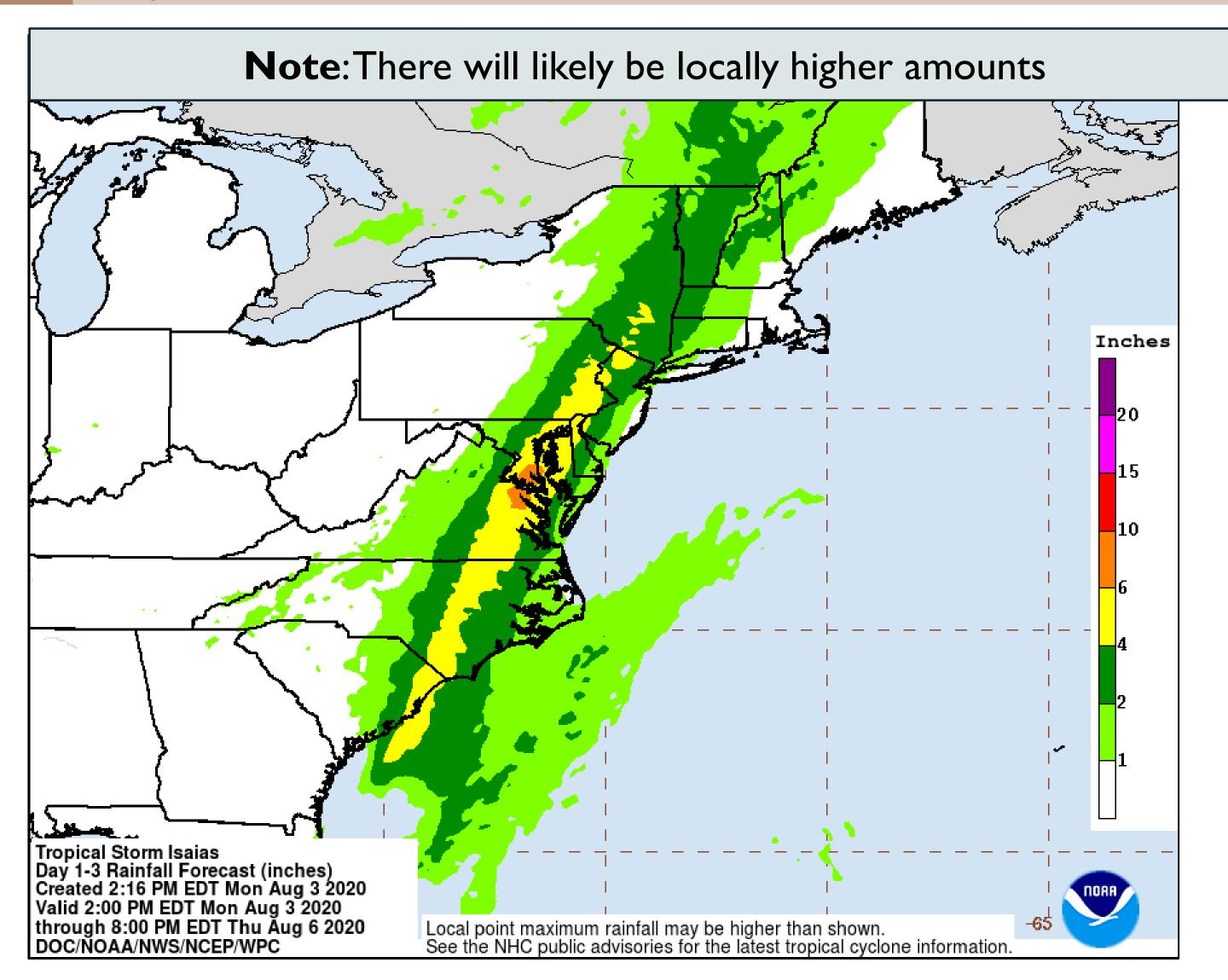


- The earliest reasonable time of arrival of Tropical Storm Force Winds for southern New England is midday Tuesday.
- However, the most likely time this area could begin to see Tropical Storm Force Winds is Tuesday afternoon/evening.

Expected Storm Total Rainfall

Tropical Storm Isaias



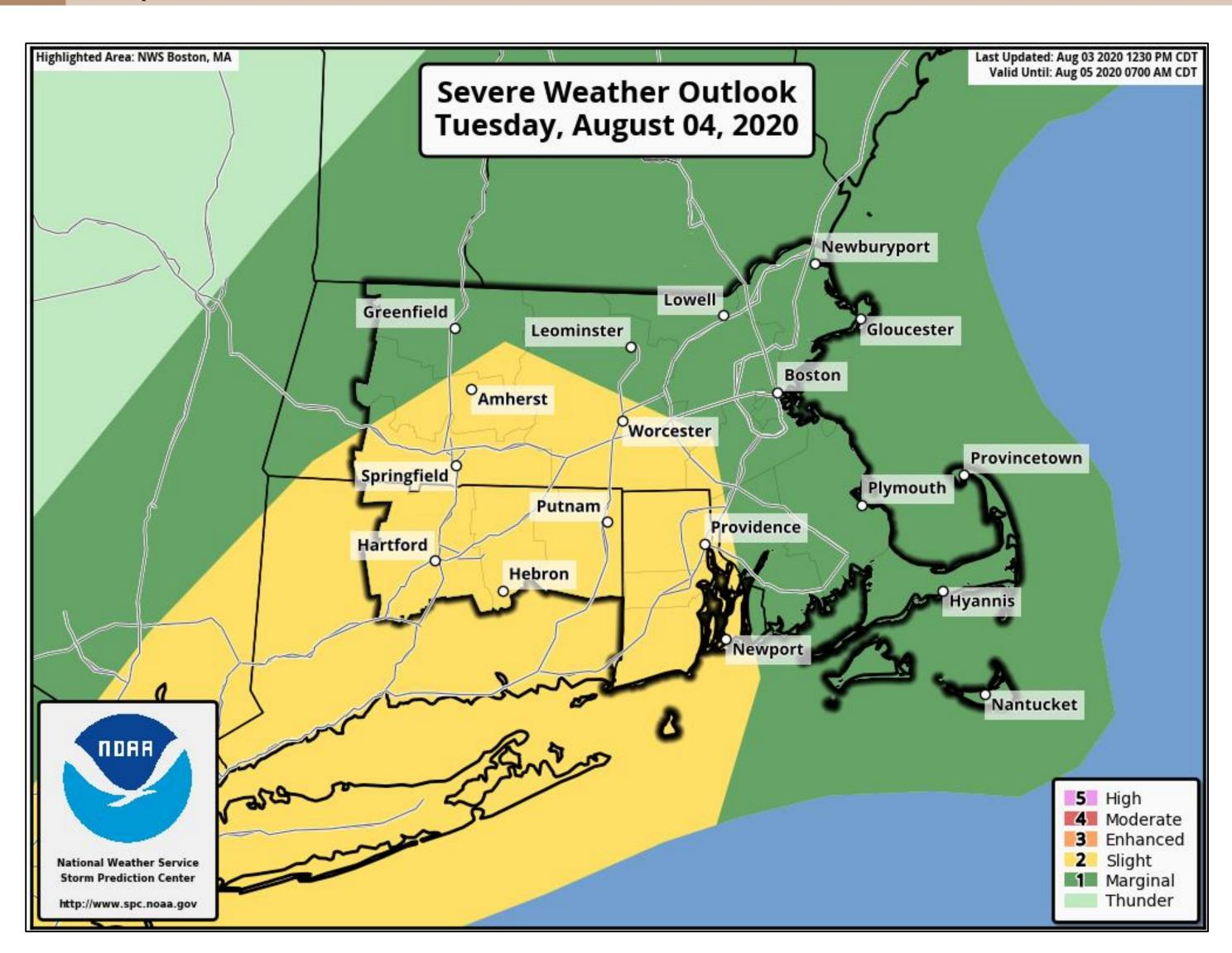


- Storm Total rainfall forecast valid Monday through Wednesday Night
- Locally, most rain will occur
 Tuesday afternoon and night

Tornado Potential

Tropical Storm Isaias





 Main threat of tornadoes would be during Tuesday afternoon and evening



Boston/Norton MA WEATHER FORECAST OFFICE

- ✓ Confidence is HIGH that the event will occur
- ✓ Confidence is MODERATE regarding impacts



Strong wind gusts expected, especially over western/central Massachusetts and northern Connecticut



Minor Storm Surge flooding with 1 to 2 feet of inundation along south coastal Massachusetts and Rhode Island



Rainfall flooding possible, mainly across western Massachusetts and western Connecticut

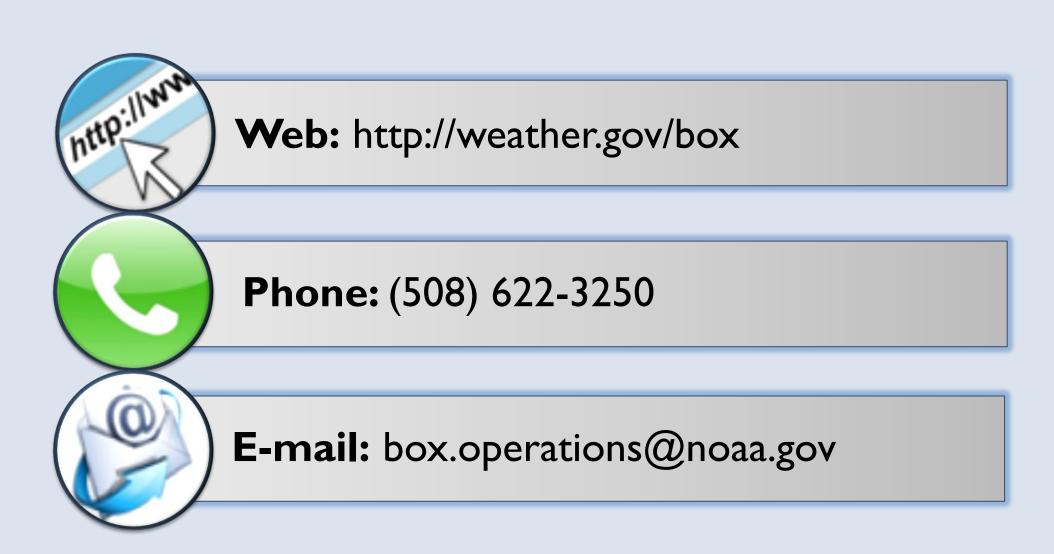


Isolated tornadoes possible Tuesday afternoon and evening



Dangerous marine conditions expected across the coastal waters. Increased risk of rip currents Tuesday and Wednesday







For the latest graphics and information go to: www.hurricanes.gov or weather.gov/box/tropical